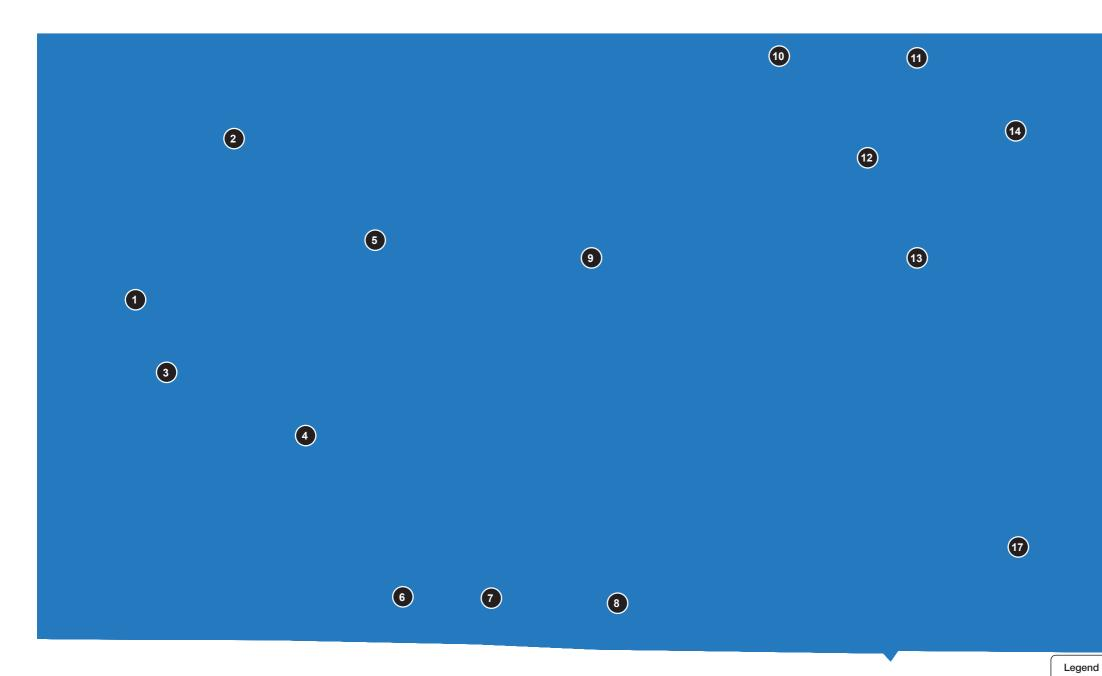

## **Treatment Recommendations Map**

This captures projects that sit within the LAPM scope. The projects have been refined based on community feedback to ensure the intent of projects selection is suitable for the local community. The projects identified are based on:

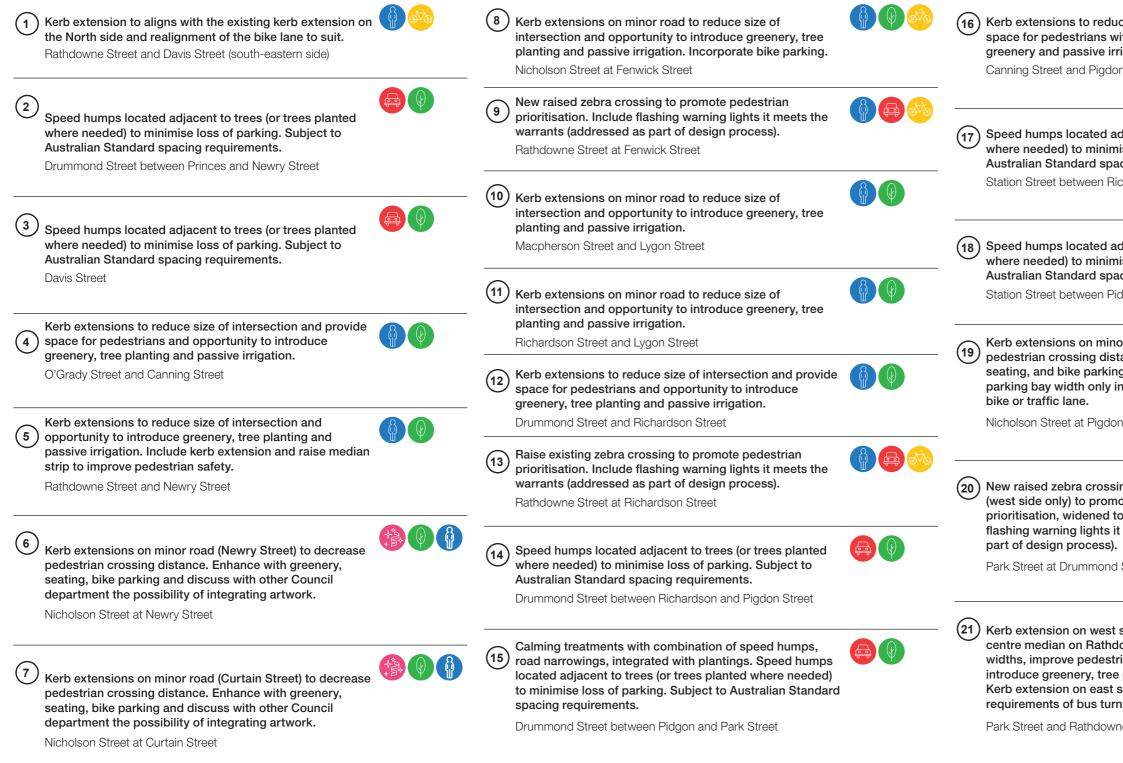
- Traffic analysis understanding how the road network is used and by whom, including pedestrian and bike riders, rat-running, and local trips.
- Road safety investigation improving infrastructure to uplift road safety for the whole community.
- Land use and built form to support the way people interact with the road space, for example around schools and shops.
- Site inspections to ensure that treatments identified are appropriate for the nominated sites and fit in with the existing street conditions.
- Support existing works programs to ensure the treatments align with projects identified through other project teams within City of Yarra.



SUBJECT TO AMENDMENTS AT THE DETAILED DESIGN PHASE ONCE/IF ADOPTED BY COUNCIL



Carlton North LAPM | City of Yarra



Driving treatments Q Greening treatments	
Walking treatments Place ma	aking treatments
Cycling treatments	
	)
ce size of intersection and provide th opportunity to introduce igation.	
djacent to trees (or trees planted se loss of parking. Subject to cing requirements.	
chardson and Pigdon Street	
ljacent to trees (or trees planted se loss of parking. Subject to cing requirements.	
lgon and Park Street	
or road (Newry Street) to decrease ance. Enhance with greenery, g. Treatment may take up one n Pigdon and will not encroach on	
n Street	
ng integrated with speed hump ote pedestrian and cyclist o provide separation of use. Include meets the warrants (addressed as	
Street	
side of intersection and raised owne Street to reduce crossing ian visibility, and opportunity to planting and passive irrigation. side not possible due to ing circle.	
e Street	

Legend