

"GEOGRAPHY IS SHIFTING SAND AND HISTORY DECEIT, NO BAIL APPEAL, HELD ON REMAND IN THE CASE OF BRUNSWICK ST"

FITZROY MON AMOR, JOHN ASHTON

Rev	Date	Purpose/Comment	Issued By
MP01	20.11.19	DRAFT MASTERPLAN	СС

Disclaimer:

While every reasonable effort has been made to ensure that this document is correct at the time of printing. RWA has relied on considerable third party information and disclaim any and all liability to any person in respect of anything or the consequences of anything done or omitted to be done in reliance upon the whole or any part of this document.

Contents

INTRODUCTION	4
ABOUT THE MASTERPLAN	6
BRUNSWICK STREET'S HISTORY	8
COMMUNITY PROFILE	10
ANALYSIS AND OPPORTUNITIES	12
CONTEXT WITHIN THE CITY	14
PLANNING	16
UNDERSTANDING BRUNSWICK STREET	18
THE THINGS THAT MAKE BRUNSWICK	
STREET"BRUNSWICK STREET"	22
ENGAGEMENT SUMMARY	28
COMMUNITY AND STAKEHOLDER	
ENGAGEMENT	30
MASTERPLAN DESIGN	
RECOMMENDATIONS	32
VISION	34
STREETWIDE IMPROVEMENT STRATEGIES	36
PLANTING	38
STREET FURNITURE, URBAN ELEMENTS AND	
LIGHTING	40
OUTDOOR TRADING	42
PAVING	44
THE OUTSTANDS	46
WESTGARTH STREET: THE BOWER KERR STREET: A PUBLIC PLATFORM	48
VICTORIA STREET: A PUBLIC PLATFORM VICTORIA STREET: A PUBLIC LOUNGE	52 56
BELL STREET: THE SUN LOUNGE	60
HANOVER STREET: NEW AMENITY BLOCK	62
TOWN HALL PRECINCT	64
TOWN HALL PRECINCT HISTORY	66
ANALYSIS AND OPPORTUNITIES	68
KEY ISSUES AND OPPORTUNITIES	70
CIVIC PRECINCT DESIGN RECOMMENDATIONS	72
KING WILLIAM STREET: A MULTIFUNCTIONAL	
GREEN STREET	7 6
CONDELL STREET: A NEW COMMUNITY OPEN	
SPACE AND PEDESTRIAN LINK	78
ATHERTON GARDEN PRECINCT	80
GERTRUDE STREET: GATEWAY	82
IMPLEMENTATION	84
SUMMARY OF PROJECTS AND ACTIONS	86
FUTURE ACTIONS	88
APPENDICES	90
SUMMARY OF CONSULTATION FEEDBACK	92





INTRODUCTION

ABOUT THE MASTERPLAN

The aim of this project is to prepare a Streetscape Masterplan for Brunswick Street, from Victoria Parade to Alexandra Parade, as well as the streets around Fitzroy Town Hall and Atherton Gardens, to guide the design and delivery of future streetscape and public realm improvements.


The objectives of the Master Plan are:

- To propose creative design solutions that enhance the area's eclectic character, history, sense of place and identity.
- To support a range of activities and public life in the street for all
- To provide community and health services and public housing with a welcoming and positive public realm interface to encourage social interaction.
- To provide a high quality public realm around existing and future buildings.
- To identify opportunities for additional trees and greenery in the precinct to improve the amenity of streets and reduce the Urban Heat Island Effect.
- To design streetscapes that encourage an increase in walking, cycling and public transport use.
- To provide high quality footpaths that consider the potential for accessible tram stops in the future and support an accessible street environment.
- To develop standard approaches for designing the footpath environment along Brunswick Street, meeting Council's requirements around

- standard details, placement of furniture, compliance and maintenance.
- To identify special places in the precinct that warrant a custom, crafted and place specific approach.
- To provide recommendations and ideas that are future proofed and consider other current and future strategic projects and Council initiatives.



Image: Marcus Bichel Lindegaard - Melbourne-61, CC BY 2.0, https://commons.wikimedia.org/w/index. php?curid=46928446



BRUNSWICK STREET'S HISTORY

Brunswick Street has always had good bones- its beginnings as one of the first north-south commercial thoroughfares connecting the city to the inner north by cable tram still defines its role as a vital link and destination today.

The architectural character of Brunswick Street too outlines both the past and the present, a condensed time line of Melbourne's tectonic shifts

Anchored by the vista of St Patricks Cathedral at rising elevation of its southern end, the street passes swagged, poly chromatic and ironwork laced edifices borne of the great boom of Marvellous Melbourne, less decorative inner city factory buildings of the 30's,40's and 50's, the modernist monoliths of Atherton Gardens and some more recent additions.

A rich social and cultural history accompanies Brunswick Street and its commercial success has ebbed and waned over the past 150 years. From the early retail boom in the 1850's, it's later 19th and early 20th century malaise, an invigoration with post world war II European migration through to the reinvigoration and gentrification of the inner city from the 1970's on.

Brunswick Street now exists in the imagination of Melburnians as a street with a grungy, colourful, alternative persona.

This reputation chiefly draws on Brunswick Street's cultural explosion in the 1980's and 90's as the preferred stomping ground of bohemians, designers, artists, radical feminists, comedians and musicians.

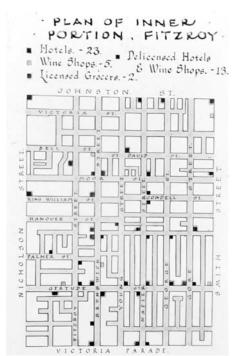
The emerging café culture of The Black Cat, Rhumbarellas and Marios provided stimulating social places to hang out. Now legendary establishments such as The Punters Club, The Evelyn and The Provincial spawned the careers of multiple

Melbourne bands and performers. Galleries and alternative bookshops sat beside local fashion and fetish purveyors.

Much of this is still present today but the bars, pubs and restaurant and retail mix has continued to evolve to reflect the changing population of Fitzroy and the increasing density of the suburb.

In developing a masterplan the design challenge will be to appreciate what has past but also see that this place is still in motion.

Past stories and fragments persist with new emerging orders constantly intersecting, overlaying and sometimes even erasing them to continue the story of Brunswick Street.



Plan of inner portion, Fitzroy, 1935



Caffe Najila poster, Red Letter Press, 1990 Source: State Library of Victoria



Black Cat Cafe, Rennie Ellis, 1980's Source: State Library of Victoria



Brunswick Street, 1970, Committee for Urban Action photographic survey of Fitzroy Source: State Library of Victoria



Poratt Knitwear factory, 243 Brunswick Street, 1964, Henry Talbot Source: State Library of Victoria



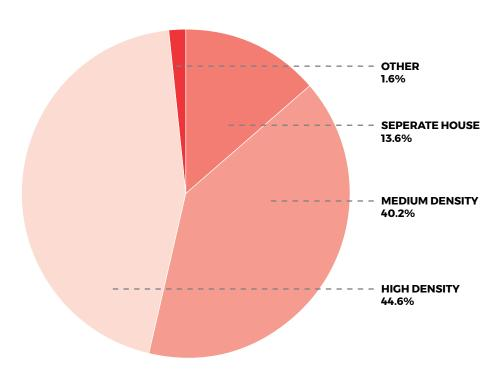
Brunswick Street, Fitzroy, 1908 Source: State Library of Victoria

COMMUNITY PROFILE

The 2018 Estimated Resident Population for Fitzroy is 11,720. The 2016 Census results indicate the following:

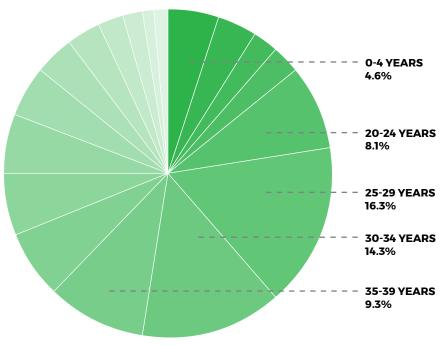
HOUSING TYPES

The majority of residents in Fitzroy live in medium and high density housing making access to public space a key consideration.



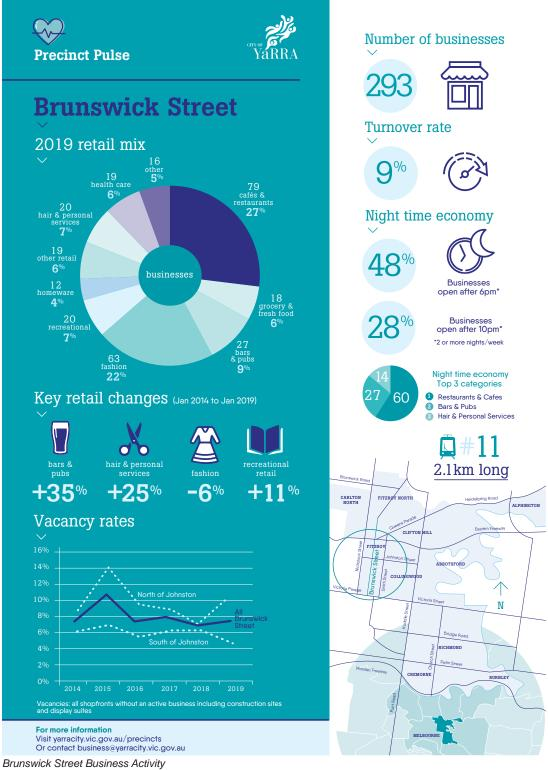
AGE IN 5 YEAR GROUPS

Fitzroy is a predominant young suburb with 69% of the population under 44 years of age and the largest age group being 25 to 29 year olds.




RETAIL PROFILE

The retail snapshot outlines a street with a high proportion of food and beverage business and an active night time economy coupled with a relatively low vacancy rate.







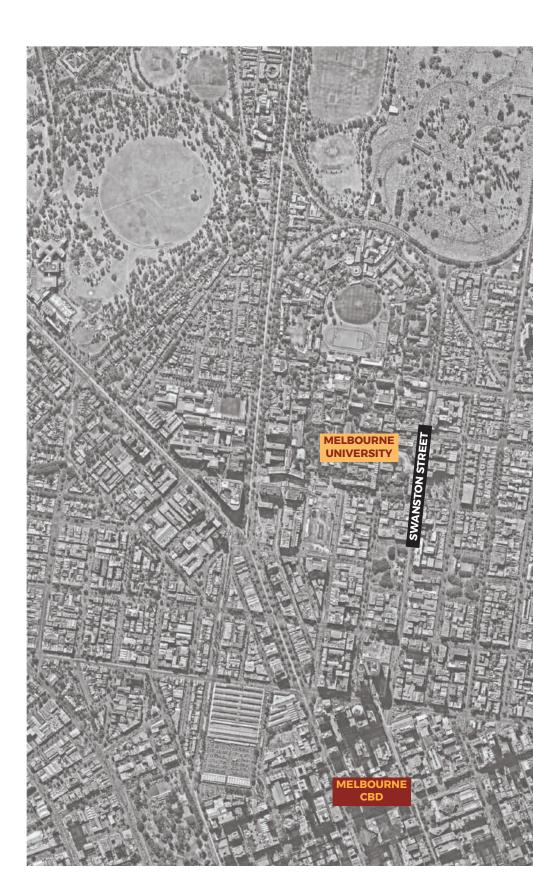
ANALYSIS AND OPPORTUNITIES

CONTEXT

Brunswick Street is a key northsouth thoroughfare leading out of the CBD via Fitzroy, Melbourne's first suburb established outside of Hoddle's city grid.

One of the first of Fitzroy's streets to develop as a commercial strip in the mid nineteenth century this activity was further consolidated with the introduction of the North Fitzroy cable tram in 1886.

Brunswick Street, along with Gertrude, Johnston and Smith Streets, form a tight network of highly active shopping strips with a complementary focus on food, diverse retail offers and entertainment.





2000m 500 1000

LAND USE AND TRANSPORT

Brunswick Street is dominated by Commercial use zoning which is the predominant frontage to the street from Alexandra Parade to King William Street.

This along with the Mixed Use and Residential zoning which surrounds the street provides the framework for a rich and thriving local activity centre, supporting a diverse local community, as well as those travelling to the area via public transport, cycling routes and the road network.

Other uses include the campuses of St Vincent's Hospital and the Australian Catholic University, along with a number of community, legal, health and outreach services

The are is well serviced for public transport. The Route 11 tram services runs the length of Brunswick Street and is intersected by the Route 86 tram service at Gertrude Street, Routes 12 and 109 trams at Victoria Parade/St Vincent's Plaza and the 200 and 207 bus services along Johnston Street.

Major cycle routes through Fitzroy run along Brunswick Street and Napier Street.

Commercial Use Residential Use Neighborhood Use

LEGEND:

Mixed Use

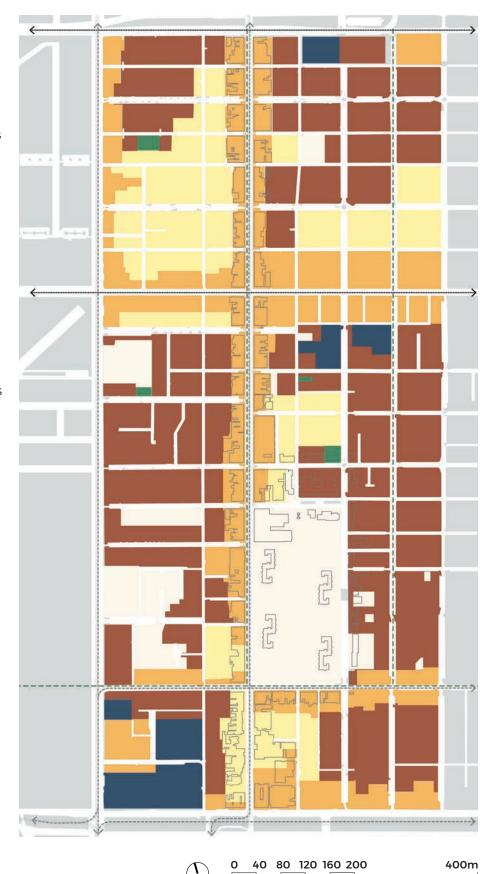
Public Use


Public Recreational Use

---- Tram Line


---- Bus Route

--- Arterial Cycle Route





Active retail frontages




Busy transport links



High density public housing



Set back residential terraces



Public/ private open space



Footpath trading

UNDERSTANDING BRUNSWICK STREET

PRECINCTS

For the purpose of the Masterplan the street has been divided into four precincts based on land use, key intersecting streets, retail mix and architecture.

The precincts also perform differently in terms of provision of street furniture, trees, outdoor dining as outlined the precinct inventories.



PRECINCT INVENTORY

ALEXANDRA PARADE TO JOHNSTON STREET

Length 542 m

Street Trees 0

Benches 5 (1 Raneri & 1

Bronwyn Snow bench)

Bins 10

Bicycle Racks 16

Awning coverage 36%

Garden bed 0m2

Tram Stops 3

Artworks 3

Outdoor Dining 86m2

MOOR STREET TO **GERTRUDE STREET**

Length 464 m

Street Trees 30

Benches 2 (O Raneri & O

Bronwyn Snow benches) | |

Bins 5

Bicycle Racks 9

Awning coverage 15%

Garden bed 6m2

Tram Stops 1

Artworks 1

Outdoor Dining 15m2

JOHNSTON STREET TO MOOR STREET

Length 364 m

Street Trees 0

Benches 6 (3 Raneri & 2

Bronwyn Snow benches)

Bins 5

Bicycle Racks 18

i i Awning coverage 40%

Garden bed 0m2

Tram Stops 1

Artworks 4

Outdoor Dining 50m2

GERTRUDE STREET TO VICTORIA PARADE

Length 257 m

Street Trees 23

Benches 1 (O Raneri & O

Bronwyn Snow benches)

Bins 2

Bicycle Racks 2

i i Awning coverage 5%

Garden bed 12m2

Tram Stops 1

Artworks 0

Outdoor Dining 0m2

PRECINCT CHARACTER

Alexandra Parade to Johnston Street

This stretch encompasses some of Brunswick Street's long standing iconic businesses- Mario's, Brunswick Street Bookstore, Vegie Bar and The Fitz along with a high concentration of cafes, restaurants, bars and independent retailers that contribute to a highly active streetscape both day and night.

A large proportion of the footpath is covered with awnings and verandahs, and this combined with outdoor dining areas leave little space for public seating and resting points.

The Brunswick Street and Johnston Street intersection can be congested at times and requires review to improve safety and capacity in conjunction with Department of Transport.

Johnston Street to Moor Street

This precinct is also high in food and beverage and retail tenancies and has similar issues as the Northern Precinct in regard to congestion at Johnston Street, and limited pavement space for new improvements and a general lack of public seating.

The outstands at the intersection of Victoria Street, on all four corners is a key opportunity for intervention.

The outstands at Moor Street also have attractive mature White Cedars, and have the potential to provides seating under the canopies and immersed in improved garden bed planting.

















Moor Street to Gertrude Street

South of Moor, Brunswick Street footpaths slightly broaden and this combined with fewer verandahs, less kerbside trading and the Atherton Gardens interface gives the street a wider calmer and more spacious feel.

In addition to retail and commercial premises this precinct contains a number of important health and community services, along with key residential entries to Atherton Gardens.

There is an amount of recent street tree planting, and there is the most potential for further planting in this precinct for both trees and gardens beds. The intersection with Gertrude Street is a key gateway into Fitzroy and intersects the Fitzroy Aboriginal Heritage Walking Trail.

Gertrude Street to Victoria Parade

The Southern Precinct is anchored by the educational campus of Australian Catholic University and the St Vincent's Hospital precinct. Fine Victorian terraces flank the street and their setback and front gardens lends a treed domestic and calm feel to the streetscape.

Footpaths area generally wide, and there is the most consistent street tree planting through this zone, and the most amount of seating boosted by the presence of the St Mary of The Cross Square which provides an expansive lawn and shaded seating at the entry to the University.

















THE THINGS THAT MAKE BRUNSWICK STREET "BRUNSWICK STREET"!

ECLECTIC PATTERNS, COLOUR AND TEXTURES

What makes this street different from other streets in inner city Melbourne? In Brunswick Street the relatively homogenous and intact Victorian shopfronts frame eclectic and ever changing layers of textures, patterns, materials, signs and symbols. This dynamic layering, reaching from the past and touching the current moment is further animated by the people and activity of the street itself.






































THRESHOLDS

That moment between street, shop or home. A myriad of tiling patterns and terrazzo tell tales of time past and present.



AWNING AND VERANDAHS

The awnings and verandahs occur in varying concentrations along the length of the street, and where they occur make a significant contribution to the look and feel of the street, both positive and negative, along with the provision of weather protection. Typically the awnings reach to the back of kerb limiting tree planting opportunities where they occur. Under the awnings there is a lot going on!













SIGNAGE

The street signage brings life, art, colour and light. Diversity diversity exists and many signs in the precinct are high quality in terms of materials, graphics and design. The emphasis should be this signage and statutory signage including parking signs should be reduced.



















ART

The Street is and will continue to be a platform for varied artistic works, sanctioned and otherwise. All of the art commissioned by the City of Yarra was executed in the 1990's.













VEGETATION

There is currently very little diversity in street tree species, and groundcover planting.

The street trees are primarily deciduous, with the exception of the native planting of Atherton Gardens from Gertrude through to King William Street.

Planting in Brunswick Street is subject to a lot of wear and tear and needs to be robust in form and tolerant of inner urban conditions.

Given limitations of space there is a reliance on borrowed greenery such as the gardens of the terraces near Gertrude Street, the Black Cat and Fitzroy Nursery gardens, Flowers Vasette and any incidental planting that is provided by retailers.

The City of Yarra Urban Forest Strategy 2017 sets out a number of recommendations in regard to increasing canopy coverage and biodiversity in street planting.

Any new planting propositions should be developed in line with these recommendations including the canopy coverage targets for public roads.







Agonis flexuosa and Dietes sp., King William Street



Pyrus calleryana (possibly 'Bradford') at corner of Brunswick Street and Victoria Street







Platanus acerifolius, Kerr Street



Melia adzerach, Moor Street



Native Planting of Atherton Gardens with mixed understory



Guerilla garden, Palmer Street



Washingtonia robusta, Greeves Street





COMMUNITY AND STAKEHOLDER ENGAGEMENT

What do you like?

In response to the question about what is special about the area, the top comments (listed in order) related to:

Heritage buildings

Brunswick Street includes long sections of intact heritage buildings that include high quality materials and interesting features such as the tiled facades and entrances.

Public art

Brunswick Street is known for its mosaic chairs and also has a number of murals and other public artworks.

Variety of shops and independent traders

Brunswick Street generally has a good proportion of independent shops, with many long standing traders.

Vibrant night life and music scene

The area has many pubs, bars and mosaic venues, some of which are much loved institutions (e.g. the Black Cat, the Evelyn).

Diversity of people

Brunswick Street has historically attracted people from all walks of life and continues to be a place of diversity and self-expression.

Sense of community

The area has a diverse mix of established residents and new people moving into the precinct, and there are a number of community facilities around the Fitzroy Town Hall that make Brunswick Street unique from other retail streets.

The Streetscape Masterplan recognises that the area has a distinctive look and feel, and the proposals included seek to add to the rich layered character and history. New public spaces

will be proposed throughout the precinct which allows the diverse community to meet and spend time in, and provides public art opportunities. Subtle improvements to the footpath are proposed, to rationalise the space ensure that the shops, venues and heritage buildings are prominent features in the street.

What could we do better?

In response to the question about what could be improved about the area, the top comments (listed in order) related to:

Prioritising pedestrians

This includes widening the footpaths, better enforcement of the footpath trading (outdoor tables and chairs), increasing pedestrian safety and access.

More trees and greenery

This includes planting more trees, increasing shade, adding greenery (such as planter boxes, and vertical greenery) and providing more green space.

Increasing bike lanes and better bike safety

This includes calls for dedicated and protected bike lanes.

Removal of graffiti and tagging

This also identified problem areas particularly where there are vacant properties.

More public art

Something that is already a feature the people want more of.

Improved safety

This is especially at night with increased lighting, and concerns about drug and alcohol use.

More bins and street cleaning

More furniture and places to sit


A more detailed response to the key issues around prioritising pedestrians, more cycle lanes, removal of graffiti, and street cleaning is set out in the Implementation Strategy...

The proposals set out in the Streetscape Masterplan maximise opportunities for trees and greenery, public art, better lighting, more bins and more places to rest and spend time, to improve the amenity and feelings of safety in the precinct.

Future consultation is planned to gain more specific feedback on the draft Streetscape Masterplan document, particularly the improvements and enhancements proposed.











VISION

The overarching vision for the Brunswick Street precinct is drawn from consultation feedback and analysis of the area, recognising the area's strengths and distinctiveness.

Brunswick Street will continue to be a place of evolving eclectic character, artistic expression and layered history, and that attracts and welcomes a diverse community, both local and those visiting.

The streetscapes will provide an attractive network of high quality footpaths and public spaces which accommodate a variety of activities, support a vibrant mixed use precinct both day and night, provide improved amenity, and create spaces to meet and spend time in.



MASTERPLAN DESIGN STRATEGIES

BRUNSWICK STREET: STREET WIDE IMPROVEMENT STRATEGIES

Through analysis and research into the key issues present on the street, a range of key opportunities for improvements have been identified These have been categorised into the following strategies:

Planting

There is little planting along much of Brunswick Street. This has been identified as a key issue both environmentally and socially, and was a key finding of the community consultation process.

Street Furniture, Urban Elements and Lighting

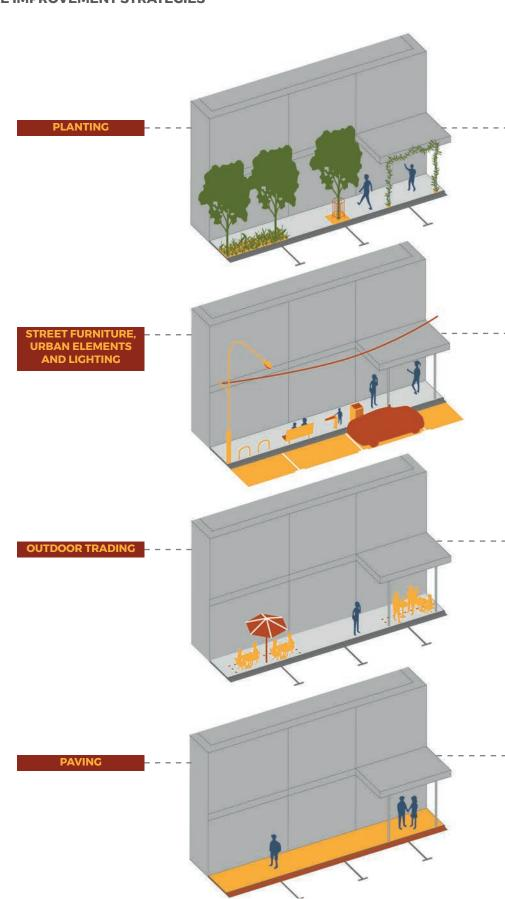
The street inventory undertaken revealed there is a deficiency in the amount of public seating available on the street. This needs to be rectified as well as the provision of more waste bins, drinking fountains, improved luminaires in lighting and consolidation of confusing signage and clutter of urban elements.

Outdoor Trading

Outdoor trading is a high level contributor to both the day and night time economy of Brunswick Street. This should be enabled to continue, whilst also prioritising the public nature of the street and allowing for clear enforcement of the City of Yarra Outdoor Trading Policy.

Paving-

The distinctive character of the street is reinforced by the simplicity and grit of the asphalt paving, as a material it is also easy to maintain and replace. This should remain as the paving type



EXISTING CONTEXT

























PLANTING

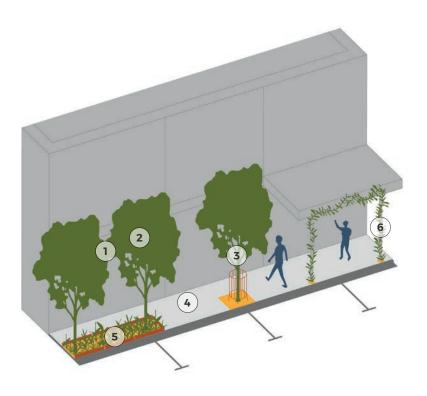
Objective

To identify opportunities for additional trees and greenery in the precinct to improve the amenity of streets and reduce the Urban Heat Island Effect to achieve outcomes as outlined in the City of Yarra Urban Forest Strategy 2017.

Design Initiatives

- Infill trees at every opportunity possible i.e. where there are no awnings
- Aim for tree spacings of 3-4m
- Where possible develop shared continuous trenching for soil volume in tree pits
- Explore use of structural soil/ strata cells in new tree pits
- Diversify range of species in both trees and groundcovers
- Increase garden bed areas where available and provide protective measure such as a 150mm high raised edge to prevent rubbish ingress and foot trekking through beds.
- Use robust semi permanent fabricated tree guards until street tree establishment is achieved
- Encourage different types of greening in front of shops and buildings, including vertical planting in canopies and against blank facades
- Consider the status of future strategic projects (e.g. potential future accessible tram stops) when establishing the placement of trees





- Plant trees where possible with tighter spacing of 3-4m to establish a dense canopy
- Plant a variety of tree species to tie into the fabric of the street and avoid monocultures.
- Protect tree planting by providing robust trunk protection and plant super advanced tree stock
- Maintain a minimum 1.5m wide footpath for pedestrian movement. and allow access from adjacent parking spaces
- Employ a continuous trench for tree and understory planting to achieve higher soil volumes. Garden beds to have a raised edge to discourage ingress of rubbish and prevent foot traffic damage
- 6 Encourage greening of awnings, verandah posts and facades using both deciduous and evergreen vines



An Adelaide precedent- vines planted in the footpath and trained to verandah



Trees planted at tight centre produces a cohesive dense canopy



Diversify groundcover planting selections and diversity of tree species for resilience and delight



Example of vertical greening

STREET FURNITURE, URBAN ELEMENTS AND LIGHTING

Objective

Provide improved public amenity, safety and universal access through the equitable and considered distribution of street furniture, urban elements and light

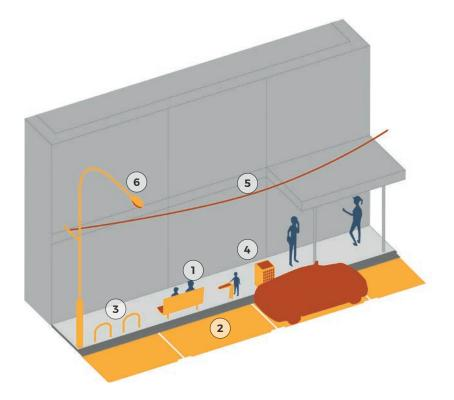
Design Initiatives

Reduce clutter and provide a cohesive public domain which encourages walking and cycling by:

- Removing old furniture and replacing with a selection from the City of Yarra Public Domain Manual
- Providing a mixture of seating types including benches and seating with backs and arms.
- Aiming for a minimum 60m distance between public benches
- Providing a consistent orientation for bicycle hoops which is parallel to the street kerb
- Introducing a minimum of 3 drinking fountains along the length of the street
- Increasing the number of rubbish and recycling bins in the street
- Planning to bundle power to reveal street architecture
- Replacing inefficient old sodium street lighting with new energy efficient LED luminaires
- Removing old furniture and replacing with a selection from the City of Yarra Public Domain Manual
- Investigating opportunities for e-charging points on the main corridor or entries to the side streets

Refer to City of Yarra Public Domain Manual: Technical Notes for furniture specification and details





- Place additional seating along the street. 60m spacing where possible.
- 2 Amalgamate parking signage and create parking zones.
- Place bicycle parking parallel to the street.
- Increase the frequency of rubbish and recycling bins on the street to reduce occurrence of littering
- Bundle power to reduce visual intrusion of power lines in front of heritage facades
- (6) Install LED luminaires to provide an even and environmentally responsible street light source



Standard City of Yarra seat



Example of power bundling in Chapel Street, Prahran

OUTDOOR TRADING

Objective

Footpath trading including dining and the display of goods can make a positive contribution to activation and liveliness of the street.

The extent of permitted footpath trading needs to be carefully balanced to:

- -prioritise clear and unobstructed movement for pedestrians
- reduce the risk of privatisation of public space
- -make greater allowances for public furniture including seats, bins and bicycle racks to be placed along the length of Brunswick Street

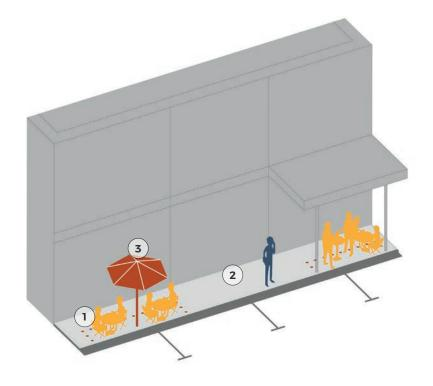
Design Initiatives

Encourage traders to continue to enrich the eclectic nature and amenity of Brunswick Street through:

- High quality signage and visual merchandising
- Provision of planting by traders as part of out fitments to add greenery to the street
- Discouraging advertising on temporary barrier screens
- Providing incentives to promote seasonal trading events
- Encourage traders to use outdoor furniture which adds character and is attractive and robust
- Install paving markers to delineate footpath trading areas
- 50% public spaces at intersecting street corner outstands when reviewing footpath trading applications.

Refer to the City of Yarra Footpath Trading Policy for additional design information.





- Paving makers to delineate areas of pedestrian movement and outdoor trading zones
- Maintain clear zones along building facades for access and pedestrian movement
- Council should only authorise outdoor furniture and fitments which furniture placed on the street by traders



attractive furniture



Structure to define outdoor trading area



Bespoke furniture with planting encouraged



Correct scale of furniture based on footpath width

PAVING

Objective

Asphalt is the paving type of choice along Brunswick Street. This assists in highlighting the colourful and eclectic thresholds to adjacent buildings as well as proving a robust and flexible surface that allows for easy services access which appears to be required constantly.

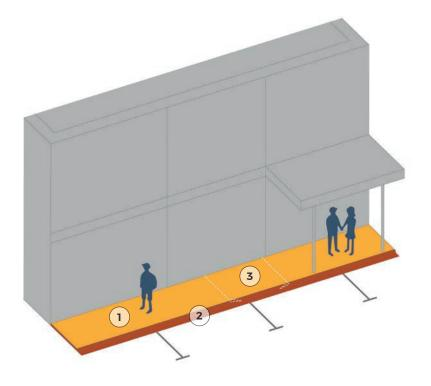
Heritage bluestone kerbs should be maintained and reinstated in areas of new works.

An easy and immediate improvement could be made through the removal of redundant vehicle crossovers through out the street and rationalisation/ reduction of the unnecessarily wide crossover in front of St Mary of the Cross Square.

Feature paving is to be reserved for outstands at street intersections which will relate to the character of the outstand. The extent and type of feature paving will be determined by existing services and maintenance requirements.

The raised crossovers installed in 2017 will be retained. Tactile indicators should be upgraded to meet City of Yarra standards.





- Maintain asphalt paving along the street.
- 2 Reinstate Heritage bluestone kerb and channel to length of street
- Remove redundant vehicle crossovers and replace with asphalt paving and adjacent kerb type

Refer to City of Yarra Public Domain Manual: Technical Notes for furniture specification and details



Don't fix it if it isn't broken!

THE OUTSTANDS

Objective

Establish a suite of smaller projects at key outstands and corners along Brunswick Street which makes the most of essential additional space not available in the typical footpath width of Brunswick Street. Some of these spaces are already fully occupied currently by outdoor dining and temporary structures permitted by Council and may in time become future opportunities.

Design Initiatives

Punctuate the length of the street with smaller pedestrian friendly gathering places that provide:

- Bespoke seating that is diverse in type and arrangement for multiple modes of use
- -Opportunity for public art including art by local Aboriginal and Torres Strait Islander artists
- Public toilet upgrades, in line with The Public Toilet Strategy - one new toilet in north precinct
- A fair balance of area dedicated to permits for outdoor dining and those maintained for public use at each outstand
- Light for both safety and ambience or creative effect
- Inbuilt power infrastructure that could support busking/ outdoor perfomance/community activities
- Attractive planting- in-ground, horizontal and vertical
- Special paving treatments that incorporate colour and crafted elements
- -Small high quality structures
- Play and engagement with children
- A celebration of local identity
- Opportunity for street furniture to use sustainable materials



A LONG HISTORY OF THE USE OF CERAMICS COULD FORM A UNIQUE OVERRIDING THEME FOR NEW **PROJECTS AT THESE INTERSECTIONS**

The Outstand projects should continue to build on the individual and eclectic character of Brunswick Street.


Brunswick Street has a long standing association with the use of ceramics and presence of ceramic artists in one form or another since the 19th century including:

- vitrified tesselated Victorian and Edwardian tiling at door thresholds
- glazed coloured tiles on shopfronts and historic pubs and hotels including the Provincial and Labour in Vain amongst others.
- Pigtale Pottery established in 1982 housed a womens ceramic collective for over 10 years
- Raneri Ceramics which was located on Brunswick Street from 1983 - mid 90's and lives on in the four mosaic benches
- Deborah Halpern lived above Black Cat Cafe for a number of years

The commissioning of new works at the outstands could incorporate briefed requirements to explore the use of contemporary ceramics in public space. There is also an artwork, "The Lovers" that was originally located on Brunswick Street and is currently stored by the City of Yarra that could be put back into the street if vertically mounted.

This would differentiate Brunswick Street projects from others in the surrounding area.


The choice of ceramics as a theme is deliberately open ended and allows for multiple interpretations from a range of cultural backgrounds and perspectives.


















THE BOWER: A GARDEN GATEWAY

WESTGARTH STREET: EAST



- (1) Garden planting surrounding seating niches
- Arched pergola to define space and provide a structure for flowering vines to provide colour and seasonal change.
- Textured intricate paving pattern to reinforce overall ceramic thematic
- Retain heritage lamp post and additional feature lighting opportunities explored

Opportunity to relocate Bronwyn Snow's 'Shine on me' bench from the Fitzroy Nursery site (scheduled for redevelopment) to this location.



OTHER IDEAS AND EXAMPLES



Seating immersed in a garden




Draws on and aims to replace the visual contribution of iconic Fitzroy Nursery which is scheduled for demolition.

WESTGARTH STREET: WEST




- 1 Existing Raneri bench is retained and is now semi encircled in planting
- (2) Arches for flowering vines, to frame views and define resting
- Long continuous winding bench provides group or single seating with a variety of outlooks
- Textured intricate paving pattern to reinforce overall ceramic thematic
- 5 Opportunity for sculpture within the garden to allow for further engagement with public art on the street
- Retain heritage lamp post and additional feature lighting opportunities explored





OTHER IDEAS AND EXAMPLES



Example of intricate brick and tile paving patterns



Garden arches with climbing planting

A PUBLIC PLATFORM: A SOCIAL SPACE IN THE MIDST OF ALL THE ACTION

KERR STREET: EAST




- Raised furniture element.
 Allowing for both substantial seating of groups and also for street performance and busking
- Raised platforms around existing tree for protection and additional seating
- Smaller seating elements define area for crossing
- Flexible spaces remain for outdoor trading. Explore the removal of the existing structure to open up this public footpath whilst still allowing for footpath trading
- (5) Textural paving pattern defines the outstand from the street
- 6 Retain Heritage lamp posts, and add additional lighting

- to provide colour and feature illumination of seating elements.
- Explore opportunity to locate new public toilet and associated DDA car space



OTHER IDEAS AND EXAMPLES



Flexible furniture for social seating and performance



Colour and tesselation to define spaces for activity

KERR STREET: WEST




- Allow for continuation of outdoor trading in the outstand, but also introduce some public seating around existing trees,
- Raised platforms around existing tree for protection and additional seating
- Textural paving pattern defines the outstand spatially from the

street

- Retain public art work: *The Upper Room's Outer Space*
- Retain Heritage lamp posts, and add additional lighting to provide colour and feature illumination of seating elements.



OTHER IDEAS AND EXAMPLES



Flexible furniture with multiple modes of use around existing planting



Colour and crafted surfaces to define the outsand

A PUBLIC LOUNGE UNDER A COLOURFUL SUSPENDED DISPLAY FOR ACTIVATION DAY AND NIGHT


VICTORIA STREET: WEST




- Introduce a catenary lighting system framing the wide view down Victoria Street. The catenary light could be a new artwork in conjunction with the other initiatives.
- 2 New intricate detailed paving to delineate seating areas
- 3 Create a public lounge by adding new seating elements

that allow for seating in groups around the Raneri benches as well as opportunities to orient out to the street


- New areas of planting to define seating zones
- (5) Retain Heritage lamp posts



OTHER IDEAS AND EXAMPLES



Articulated canopy above the street adds interest, colour and projects shadows onto the ground below



Light projection animates the ground plane at night

VICTORIA STREET: EAST




- New intricate detailed paving to delineate seating areas
- Retain existing mature *Pyrus* calleryana 'Bradford.'
- Protect trees with increased garden bed / permeable surface area.
- Create a relationship between the new geometries of seating

and pavement and the existing Raneri bench to give the art work a bold and colourful new setting. Include feature lighting for inviting night time ambience

Maintain area for outdoor dining but remove unattractive planter boxes and replace with seating/ and or a immersive pergola structure that allows

for public occupation adjacent to licensed area





OTHER IDEAS AND EXAMPLES



Pavilions that can support public use and delineate outdoor dining spaces



Seating that allows multiples ways of occupying the space

THE SUN LOUNGE: A SPACE WHICH MAXIMISES SOLAR ACCESS FOR REST AND PLAY

BELL STREET: WEST



- A platform for sunning, lounging and gathering
- Explore new feature planting to provide a moment of difference and a focal point in the street
- New feature pavements with a high level of craft and custom materiality
- Rope hammocks are playful for both adults and children
- S Retain heritage lamp post and additional feature lighting opportunities explored



OTHER IDEAS AND EXAMPLES



Integrated lounging furniture and planting



Places for relaxation and play

NEW AMENITY BLOCK AT HANOVER STREET

HANOVER STREET: WEST



- 1 Placement of public bathroom. This will require the removal of one 15 minute parking space and extension of the outstand kerb. Facade treatment to be designed. Access doors on the footpath side of the structure
- Planting bed to be reconfigured and extended to wrap around the toilet structure.
- New planting in existing garden bed.
- Retention of outdoor trading area
- (5) Replacement of 15 minute parking/ permit parking with DDA car space.



OTHER IDEAS AND EXAMPLES



Bespoke facade treatment to amenities




Lockable facades with visual permeability for safety





TOWN HALL PRECINCT HISTORY

"From the 1920's, Gertrude Street established itself as an important hub for Aboriginal people, accommodating a number of community-led health and welfare facilities and meeting places. To commemorate the area's Aboriginal history, a walking trail has been created to encourage people to visit the many institutions and community led facilities that used to operate in the area"





10 George Wright Hostel

66 George Street
Established as a half-way house by Aboriginal Hostels Limited and the Victorian Aboriginal Health Service in 1974, this building was officially named the George Wight Hostel in 1986. The shelter was initially set up in response to the many homeless men in and around Fitzry. Over the years, the Hostel has played at lat I of in helping homeless men in the Fitzry area to get but on their feet by prouding access to basic services including health, welfare and employment. For many who have stuged here, the Hostel has seneed as anything from a sanctuary from life on the streets to a starting point for linking back into the broader society. The Rotel was named after George Wight, one of Fitzroy's 'lane boys', a homeless man and a well-known local identity.

108 Smith Street

Established in 1976, the Victorian Aboriginal Co-operative Limited provided local housing and welfare services to the Aboriginal community of Melbourne The Co-op was directly involved in, or provided its meagur esources towards, the establishment of a number of Aboriginal community-controlled organisations and services such as the Fitzory Stars Aboriginal Youth Club Gymnasium Incorporated, Koori Koliji, Aboriginal History Program, Melbourne Aboriginal Community Youth Support Scheme, Eric McGuiness Study Centre, Victorian Aboriginal Education Association, Aboriginal Housing Board of Victoria, Melbourne Aboriginal Education Association, Camp Jungal, Melbourne Blacks Basketball Club, Yappera Childrens Services, Victorian Aboriginal Youth Spot and Recreation, National Council of Aboriginal and Torres Strait Islander Women, and the Koori Kitchen.



99 George Street

14 Koori Kollij

42 Cambridge Street, Collingwood

42 Cambridge Street, Collingwood
Established in 1982, Koot Kolij was an Aborginal health worker training
program that forged new and enduring standards of Aborginal healthcare in
Australa. Brom from the philosophy of Aborginal control of Aborginal affairs,
the Yolij' was created to ensure that Aborginal people were an integral part
of healthcare within their communities. A venture of the Victorian Aborginal
Health Service, the first intake attracted thirty Aborginal students. With
enrolments from across the country, graduates returning to their communities
were able to share newly learned skills and implement important changes to
health service delivery. While focusing primarily on health worker training,
course offerings soon expanded to include politics of health, media, art and
music. Koori Koliji was a place where many students first learned of their
country's history and how to create positive changes for their people. Many
graduates continued on to fulfil senior leadership roles in their communities.

258 Gore Street
In 1943, Pastor Doug Nicholls and his wife Gladys Nicholls, with support from
the Church of Christ, established a church service that attracted a devoted
Aboriginal congregation and famous international guests. Pastor Doug Nicholls
remained Pastor until 1970 and he became a great leader for the Aboriginal
and Torres Strait Islander people of Australia. In 1962 he was named Victorian
Father of the Year, in 1950 he was proclaimed Taga Ammus' (Headman) by
the Torres Strait Islander people; in 1972 he became the first Aboriginal person
to be krighted; in 1956 he became Governor of South Australia; in 1959 he was
crowned King of Moomba; in 2007 a statue of Pastor Sir Doug and Lady
Gladys Nicholls was unveiled in Parliament Gardens, Melbourne; and in 2008
the Nichols framily launched Dunglia Wamajuri (Reve People) Exhibition on
the Life of Pastor Sir Doug and Lady Gladys Nicholls.

Prizzoy Aborginal Community Despite the effects of colonisation, Aboriginal people and culture survived and the strong bonds between families and clans could not be broken. From the 1920s onwards, the Aboriginal community of Mebioure began to steadily increase with the wave of Aboriginal people coming straight from the missions such as Thomas James, Graze Brux, Marqaret Tucker, Martha Nevin (Wandin, Wurundjeri women) and William Cooper, who moved to Fitzroy from Cummeragunja between 1920 and 1935.



The Aboriginal History of Fitzroy


Dispossession and Dispersal of the Wurundjeri

(Woiwurrung) People
The Wurundjeri (Woiwurrung) people before contact lived, worked and looked after the land in the area now known as Fitzroy since the beginning of time. The cities of Fitzroy and Collingwood now stand on these traditional lands.
The settlement and development of the city of Melbourne impacted heavily upon the Wurundjeri people. Dispossession of land, dislocation, frontier clashes, massacres and the impact of introduced diseases saw a darmants decline in Aboriginal populations of the area. In 1835, Wurundjeri 'Ngurungaetas' (or tribal leaders) Billibellary and Bebejan were tricked into signing a treaty (later deemed invalid by the English government) with visiting businessman, John Batman, that signed over a large portion of Wurundjeri land in exchange for gifts such as flour, blankets and steel axes.

gifts such as flour, blankets and steel axes.

As the government tried to assimilate Aboriginal people into white society, the Wurundjeri people were encouraged to move to the Merir Creek Protectorate Station. When this failed, people were moved to the Acheron Mission Station, and later to Cornadnerk (run by the Aboriginal Protectorate Board), near Healesville (see map below). Coranderrk was closed in the 1920s by the government, but some of the Wurundjeri refused to leave and stayed on.

Fitzroy Aboriginal Community






Brunswick Street - New Town. Nr. Melbourne from the front of our house. June 1841, Sarah Susanna Bunbury, Source: State Library of Victoria



Gertrude Street Shops, including Nick's Hairdressing, Continental Medal handmade shoes, Phillip Rodgers, 1980's, Source: State Library of Victoria



1984 Fringe Arts Festival Source: State Library of Victoria



Moor Street, Fitzroy, from Smith Street to Gore Street - south side. Committee for Urban Action (Melbourne, Vic.) 1970 Source: State Library of Victoria

ANALYSIS AND OPPORTUNITIES

TOWN HALL CIVIC PRECINCT

The Town Hall Precinct is seen as the civic hub of the area covered by the masterplan and has much potential to be improved with an increase in the quality and quantity of open spaces and improved pedestrian connections.

A number of important community facilities are co-located in the precinct including the Fitzroy Police Station, Fitzroy Library, Connie Benn Centre (a family and childrens' hub), Yarra Youth Centre, Fitzroy Legal Service, Florence Peel Centre, Acacia Fitzroy Crèche, Sacred Heart School, All Saints Church, Cubbies Adventure Playground and school as well as public parks.

Formal and informal public spaces are well used in the area, such as the Condell Street Community garden and the King William Street closure as additional recreational space for students of the Sacred Heart School.

The historically significant Fitzroy Town Hall, which is regularly used for events. presents a grand facade to Napier street and its forecourt accommodates much foot traffic for those travelling to the library and surrounding parks.

ATHERTON GARDENS PRECINCT

The masterplan scope includes the street interfaces with the residential Atherton Gardens Estate. Generally there is a fence at the property line with a number of small forecourts and car park entries on all sides.

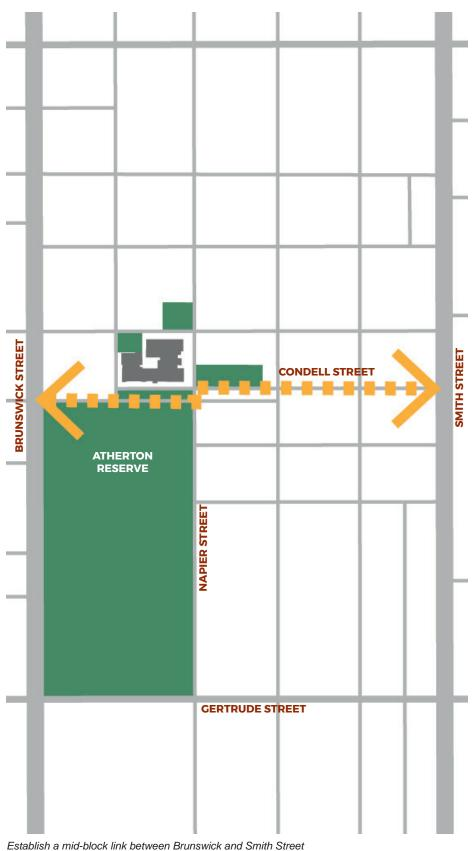


Objective

Enhance the civic hub and gateway to the Brunswick Street activity centre through the provision of increased and improved public amenity and enhanced pedestrian and cycle connections.

Design Initiatives

- -Reconfigure streets and to expand public open space and provide greater opportunities play, community activities and establish an improved connection between Brunswick and Smith street.
- Upgrade to higher quality paving
- Investigate high quality lighting design and replace inefficient old sodium street lighting with new energy efficient LED luminaires
- -Create a safer pedestrian and cycle experience, especially between community facilities and the Sacred Heart School
- Advocate for increased permeability, physical and visual, between the streetscape and Atherton Gardens
- Increase community amenity and structure open space to accommodate for future growth
- Upgrade existing public space to better connect to public buildings
- Celebrate Indigenous and Torres Strait Islander heritage Atherton Gardens. and highlight the Aboriginal Heritage marker
- Amplify the gateway to Brunswick street at Gertrude Street intersection
- Increase planting in volume and species diversity
- Removing old furniture and replacing with a selection from the City of Yarra Public Domain Manual



Establish a mid-block link between Brunswick and Smith Street which prioritises pedestrians and cyclists day and night



KEY ISSUES AND OPPORTUNITIES

King William Street

King William Street is partially closed. At the intersection to Brunswick Street access is afforded to a rear laneway access and four fifteen-minute parking spaces and two one-hour spaces, along with the entry to Foodworks loading zone.

The remainder of King William Street is closed with removable bollards. Controlled access is currently provided for rubbish collection, access to All Saints Parish and Sacred Heart school car parking, along with occasional use as a site for a community soup van.

Students of the Sacred Heart School use the road during recess and lunch times as additional break out space due to the constricted area available on the school grounds.

At eastern end of road closure, there is a link to Atherton Gardens (alongside Cubbies). Many young people run or ride through the link and into the road space which is a safety issue that require resolution

The street comprises predominantly asphalt surfaces and existing street trees are planted directly in the road pavement and are in poor condition. Subsequently the street has little shade, no seating and little visual appeal beyond some of the fine Victorian halls that line the street.

King William Street provides the opportunity to develop a truly shared space that prioritises pedestrians and accommodates its many active uses in an attractive setting with increased amenity in the way of art, high quality pavements furniture and planting.

Condell Street

There is the opportunity to extend the widening of King William Street and connection through to Napier Street and beyond through the removal of the right of way and the creation of Condell Street as a one way street.

This would have the benefit of creating a significant new fifteen metre wide public space with excellent solar orientation, and could include an expansion of the community garden, additional shelters and community gathering facilities and a pedestrian route with new lighting and avenue planting.

The existing toilet block is no longer compliant and is proposed to be relocated with a new facility on Hanover Street.

Young Street

Young Street is a one way local access road with very poor pedestrian amenity. The footpaths on either side are very narrow, with the west side often obstructed with parked cars semi mounted on the path. A redress of parking arrangements is required to either extend a footpath on one side or alternatively investigate a shared street option.

Town Hall Forecourt

The forecourt currently presents as little more than an empty wide footpath of aged concrete, providing little amenity or civic foregrounding to the Town Hall. This feeling of neglect is further added to by the random placement of signs, poles, lights and bike racks throughout. There is little in the way of signage or information that describes the important history of this building.

The forecourt could be carefully upgraded in quality and arrangement to continue to support the many events and festivals that spill out into Napier Street along with just being a good place in which to enjoy sitting on the steps in the morning sun.

Moor Street

The Fitzroy Library is an important community resource but the entry is not readily visible or celebrated. Visitors to the Library often congregate in front of the library entrance but there is a narrow footpath. By widening the footpath through the removal of two car parks would provide additional space for seating and signage at the entry.

Town Hall Courtyard

The Town Hall courtyard is an unrealised gem. It is the disabled access route into the Town Hall but issues such as rubbish storage and collection, along with heritage surfaces and lack of adequate night lighting have prevented the space being utilised in a way which encourages occupation. Evaluating the potential for the Library to access the Courtyard should be investigated.

Florence Peel Reserve

The Florence Peel Centre is used every day for a variety of groups, including senior citizens and Atherton Gardens residents. With a north facing aspect this small pocket of land has the potential to provide a breakout and meeting space adjacent to the Fltzroy Library. It currently has attracted a plethora of clutter including donation bins and share bike racks that could be located elsewhere to free up this space.

Yarra Youth Centre

The Yarra Youth Centre provides and important space for young people in this area requires improved linkages and wayfinding to other services in the Precinct. There is also a current issue with young people crossing between the Youth Centre and Atherton Reserve and having near misses with cyclists who are moving at speed down Napier Street. Signage and crossings could be considered.



King William Street connection is car dominated



Controlled entry to King William



Community gardens have made a new positive contribution to the street



Existing amenity does not meet current access standards



Young Street has poor pedestrian amenity



Fitzroy Town Hall forecourt has attracted alot of clutter over the years



Fitzroy Library entry lacks visibility



Underutlised courtyard at the rear of the Town Hall



Florence Peel Reserve

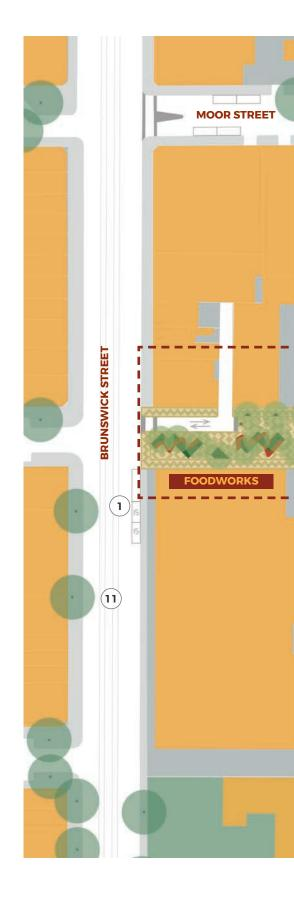
CIVIC PRECINCT DESIGN RECOMMENDATIONS

TOWN HALL CIVIC PRECINCT

- Relocate 15 minute parking and loading bay to Brunswick Street and extent outstand. To be reviewed in wider parking strategy
- Widen footpath on west side of Young Street and relocate parking to east side only. Could also be a raised road section.
- Remove two on-site car spaces and clutter and redesign this as a pocket park which links to the Fitzroy Library entrance
- Remove two car parks and extend outstand to provide a more prominent entrance to Fitzroy Library, including seating and signage.
- **5** Locate permit parking for two Library vans in these spaces
- 6 Redesign courtyard as a new outdoor space that is linked to Town Hall activities.
- Replace asphalt and concrete pavements with high quality bluestone paving. Remove carparking and accommodate necessary vehicle access along the site frontage. Explore opportunities for seating, landscaping and facade lighting
- 8 Provide extended outstand for greater pedestrian connectivity
- 9 Provide extended outstands on either side of the street for safer crossing point for those travelling between Atherton gardens and Yarra Youth Centre
- Develop an overall wayfinding and interpretation strategy for the precinct
- Provision of more seating infront of community services and explore removal of tram

shelter beneath awning

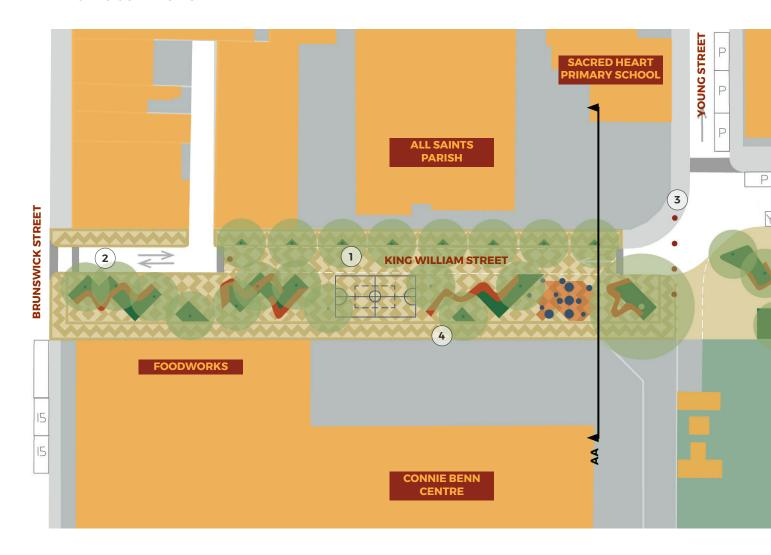
(12) Investigate opportunities for e-charging points





CIVIC PRECINCT DESIGN RECOMMENDATIONS

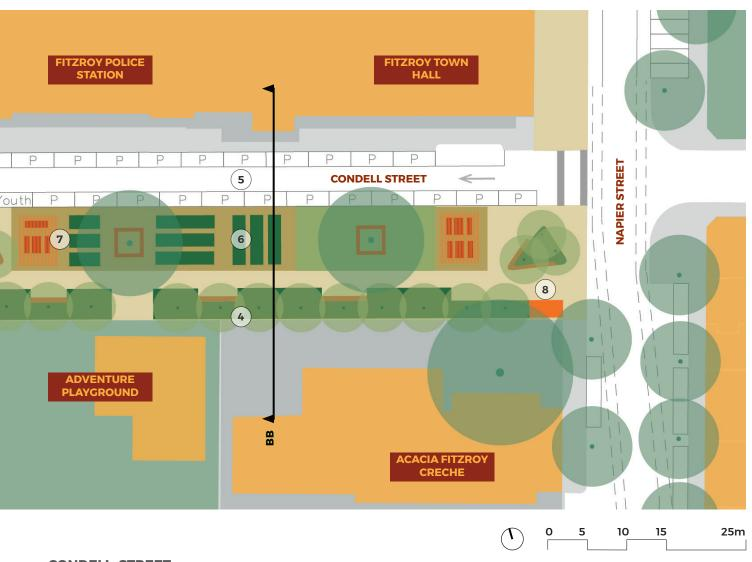
A NEW CIVIC CONNECTION



KING WILLIAM STREET

- Establish a controlled one way shared space at King William Street with no kerbs, new attractive street and garden bed planting, furniture, some nature play elements, and linemarking for balls sports that support the Sacred Heart students use of this space during school breaks and lunch
- Retain two way access to King William Street from Brunswick street for access to laneway

- Relocate removable bollards to reduce conflict for cyclists and pedestrians exiting the Atherton Gardens laneway
- Employ more attractive fence types to interface with new public open space. Allow for greater visual delight and connection between facilities where possible. Incorporate public art and planting opportunities



CONDELL STREET

- (5) Condell Street to become one way. All parking will be permit parking only for Police, community services and accessible parking
- (6) Remove Right of Way and extend the central median to create a new expanded public space which could contain the following: Improved community garden with the potential to be expanded Community facilities such as shelter, BBQ, lawn and picnic seating

A new pedestrian link with

Drinking fountains Remove existing public toilet and replace with new facility in

new lighting and significant

More seating and gathering

tree planting

spaces

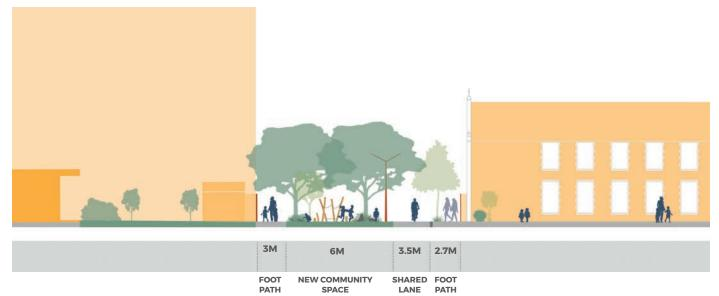
- Hanover Street. (8) Possible location for potting
- shed and equipment store to support community garden

A MULTI FUNCTIONAL GREEN STREET

KING WILLIAM STREET



Proposed view: King William Street shared space



Section AA - King William Street shared space

EXISTING CONDITIONS



OTHER IDEAS AND EXAMPLES



Integrated urban play



Shared zone with integrated planting


A NEW COMMUNITY OPEN SPACE AND PEDESTRIAN LINK

CONDELL STREET

Artists impression for further exploration



Proposed view: Condell Street Link



Section BB - Condell Street community garden and facilities

EXISTING CONDITIONS



OTHER IDEAS AND EXAMPLES



Lush and robust plantings with generous shady canopies



Productive gardens and community facilities

ATHERTON GARDENS PRECINCT

PRECINCT CHARACTER

Napier Street

Napier Street is partially closed to traffic and is a key pedestrian and bicycle route through Fitzroy. Lined with mature street trees, there is a small seating area located at the closure.

Due to the mature trees the street lighting is perceived to be poor.

Gertrude Street

The Gertrude Street footpaths, kerbs and planting are in good condition. It is in this section that some of the fencing has been removed to open up the Atherton Gardens landscape to the street and should be encouraged.


The corner of Gertrude Street and Brunswick Street, co-located with the tram stops and some of the important stops on the Aboriginal Heritage Walking Trail is an important gateway into the precinct and there is the opportunity to create a new space and focus on Aboriginal culture and art at this intersection to provide education about significance of the area for Aboriginal and Torres Strait Islander people and make the walking trail more visible.



Napier Street closure



Napier Streetscape



Gertrude Streetscape



Gertrude Street tram stop

OPPORTUNITIES

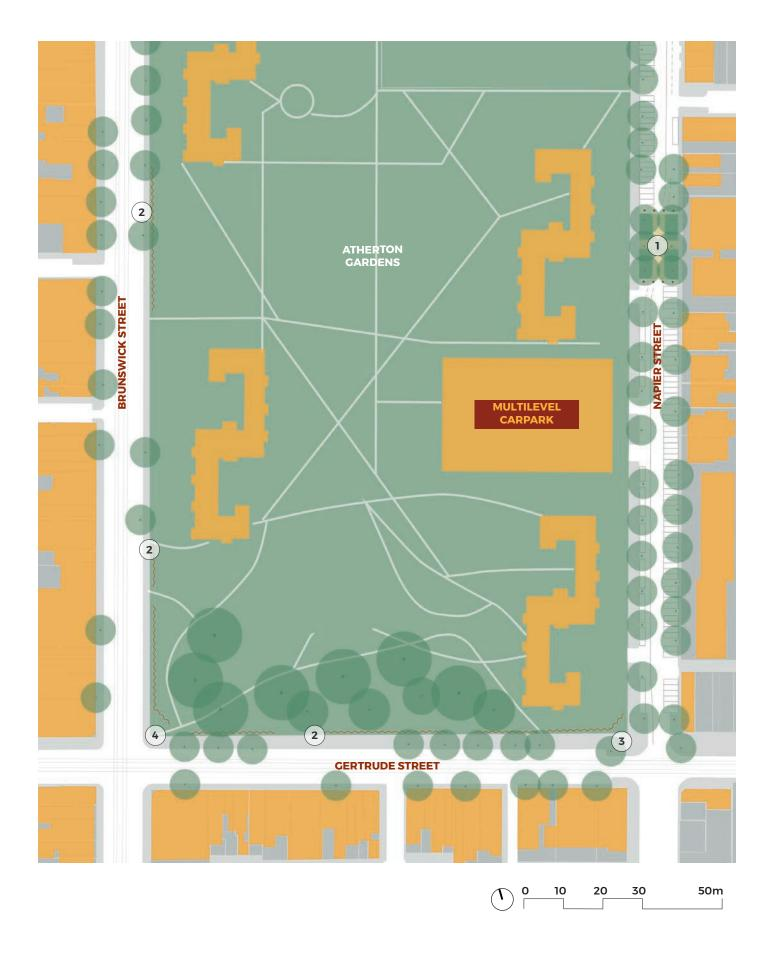
- Rejuvenate Napier Street closure with new understory planting, upgraded paving and social seating and review street lighting
- Make recommendation to
 DHHS to remove fence line
 where it denies access to
 Atherton Reserve
- Consolidate furniture and provide covered waiting area at Gertrude/ Napier street intersection tram stop
- Create new gateway landscape at the Gertrude/ Brunswick



Redundant fencing



Public vs private conflict



GERTRUDE STREET GATEWAY


GERTRUDE STREET: EAST



- Negotiate with DHHS to open up the corner to create a new meeting place and gateway to Gertrude Street
- 2 Create a welcoming entry to the Atherton Gardens. Make the Aboriginal Heritage marker more prominent.
- Commission a significant art work which celebrates

- Aboriginal and Torres Strait Islander history in Gertrude Street
- Locate a custom tram stop shelter that is integrated with new artwork and public realm improvements on this corner
- (5) Retain heritage lamp post and install feature lighting to structure corner at night
- Explore opportunities for new trees and greenery at the corner and along the edges with the estate to offer improved amenity and shade and reflect the local identity

EXISTING CONDITION



OTHER IDEAS AND EXAMPLES



Trams Shelter to be an integral part of the integrated art for the corner



Tiered seating overlooking all the action





SUMMARY OF PROJECTS AND ACTIONS

This section provides a summary list of the projects that have been identified in this report. Further details will be added to this section following consultation feedback.

Street wide improvement strategies

- Planting of new trees and greenery along Brunswick Street corridor.
- Upgrade/installation of street furniture, including seats, bins, bike parking and drinking fountains.
- · Investigate power bundling.
- Investigate replacement of existing lighting with LED efficient lighting.
- Install paving markers to delineate footpath trading areas.
- Reinstate heritage bluestone kerb and channel along the length of Brunswick Street.
- Remove redundant crossovers and replace with asphalt paving and adjacent kerb type.

New public spaces on the side streets - kerb outstands

- Westgarth Street
- Kerr Street
- · Victoria Street
- · Bell Street
- Hanover Street

Town Hall Precinct

- New public space at King William, Condell and Young Street
- Upgraded forecourt in front of Fitzroy Town Hall
- Public realm improvements at Library forecourt, Florence Peel forecourt and Fitzroy Town Hall courtyard

 Pedestrian crossing improvements on Napier and Moor Street.

Atherton Gardens Precinct

- New gateway space at Gertrude Street / Brunswick Street intersection
- Public realm improvements at Gertrude Street / Napier Street intersection
- Improved landscaping and lighting at Napier Street road closure

Further projects

- Future strategic work to investigate allocation of road space and key intersections to deliver improvements for pedestrians and cyclists. Timing to be determined when accessible tram stops are due to progress in the precinct.
- Investigate opportunities for a diagonal (scramble/Barnes) crossing at Johnston Street / Brunswick Street intersection.
- Support Council initiatives to improve access into shops, such as temporary ramps.
- Advocate to Department of Health and Human Services to remove fencing along edge of Atherton Gardens.
- Advocate to Department of Transport to remove tram shelter outside Connie Benn Centre.



FUTURE ACTIONS

The consultation has raised a number of other issues faced in the area, which predominately relate to the road space (between the kerbs) and private property. Although these are out of scope for this project, it is important to acknowledge these and consider how they can be addressed through future work. This chapter outlines the key issues that have been raised and provides recommendations for future actions to investigate these. This chapter also highlights other projects that are happening now or in the future which need to be coordinated with the Streetscape Masterplan.

Accessible tram stops

Council understands that the Department of Transport (DoT), who are responsible for the tram route infrastructure, have the obligation to provide upgrades to all tram stops to make them accessible (Disability Discrimination Act (DDA) compliant).

At this stage it is unclear when this is likely to happen along Route 11 on Brunswick Street, and at the time of writing there are no committed funds to deliver the work. Although it is not clear what style or location of tram stops, for the purpose of the testing the Streetscape Masterplan the following assumptions have been made to help with future proofing the proposals:

- The stops at the Johnston Street, Gertrude Street and Alexandra Parade intersections will likely remain near either side of the intersection as they serve as interchanges with other tram and bus routes.
- The two stops in between the Gertrude Street and Johnston Street stretch (820m long) are relatively close together and therefore DoT may investigate whether there is any benefit to

- consolidating the two tram stops, as this has been done for other projects.
- As Brunswick Street is a Council owned local road, there will be more flexibility in terms of the style of stops and supporting placemaking measures proposed, provided that they still meet any requirements around tram journey times, performance of intersections etc.

The tram stops are an important part of the street and any changes to them should consider what the community have already said in terms of what they value about the area and what they want to see improved. The consultation feedback captured through this project will be used to assist with any initial discussions with DoT about tram stops. This includes but is not limited to the following:

- Supporting the shops and independent traders
- Providing more space for pedestrians and cyclists
- Providing more trees and greenery
- Contributing to the area's eclectic character and heritage buildings
- Reflecting the significance of the area for Aboriginal and Torres Strait Islander people, particularly around the intersection with Gertrude Street and along Gertrude Street (if Route 86 tram stops are upgraded in future)
- Providing more places to sit and improved lighting

In testing the Streetscape
Masterplan's response to potential
future tram stops, the key aspect
at this stage relates to the planting
of trees along Brunswick Street,
and ensuring that the placement
of trees considers existing and
potential future tram stop locations,
based on the above assumptions
and continued discussions with
Department of Transport.

It is also important to ensure that current issues with existing tram stop design are dealt with in the short term where this is possible. In particular, we have heard that the tram stop shelter (which is situated under an awning) outside the Connie Benn Centre greatly restricts footpath space and should be removed. The Streetscape Masterplan recommends that discussions with the Department of Transport take place to address this issue.

Allocation of road space

Along Brunswick Street, the scope of work is focused on the existing footpaths and does not include the road space (in between the kerbs). It is noted that road space comprises approximately 75% of the available street space so has to be considered at some stage albeit this will be a complex work area where there will be divergent views around how this space should be allocated and how the street should function. One of the main reasons that the project does not include the road space is because strategic work has not yet been carried out to deliver accessible tram stops along the corridor (as discussed above). When this does come forward it will be an ideal opportunity to consider the allocation of road space on Brunswick Street (including car parking) and to carry out strategic work to determine the role of Brunswick Street in the wider street network in Yarra. It is noted that Brunswick Street is Council managed road (not VicRoads) so presents more opportunities for how the road space is divided up.

Through the community consultation, many people have expressed the desire for wider footpaths and increased bicycle lanes, which are not within the scope of this project. The Streetscape Masterplan acknowledges these important issues and recommends that future strategic work (such as an integrated transport corridor study) is carried out in future to explore the allocation of road space and be coordinated with any potential tram stop proposals to ensure a holistic approach to the street.

The existing Streetscape Masterplan provides relatively light touches to the footpaths along Brunswick Street (e.g. rationalisation of street furniture) which won't greatly impact any potential future changes to the road space. The planting of trees as identified in the Streetscape Masterplan will bring many benefits to the street, however when they are taken forward will need to check the status of any future strategic work to ensure it is future proofed. Most of the tree planting opportunities are in the Moor to Gertrude Street precinct (particularly around Atherton Gardens) where the footpaths are slightly wider already.

It is also worth considering the potential for interim measures that look at the potential for temporary reallocation of the road space (e.g. sections of the 2m wide car parking) for other uses, such as greenery, seating, bike parking as means for testing reallocation of the road space at a localised level. The Streetscape Masterplan recommends that this be explored in the short term.

Key intersections

Brunswick Street intersects with many other busy streets, including Victoria Parade. Gertrude Street. Johnston Street and Alexandra Parade. Some of the feedback received and observations note that these intersections (most of which

are VicRoads managed with the exception of Gertrude Street) are poor for pedestrians and cyclists. There is the opportunity for these intersections to be reviewed in future (as part of strategic work or through other opportunities), looking at:

- Reduced road crossing times and shorter crossing distances
- Improved pedestrian amenity, including more footpath space, wider crossings and public realm improvements.
- Improvements to cyclist safety and reductions in delay

At the Brunswick and Johnston Street intersection, the community suggested implementing a diagonal (also known as a scramble) crossing. The Streetscape Masterplan recommends that this be taken forward, to investigate opportunities for scramble crossing as a trial or potentially as a permanent change.

Access into shops

Accessibility into shops has been raised as an issue and impacts a range of people, including wheelchair and pram users. The issue of providing step free access into shops is a challenging one, particularly as many properties are heritage and given the relatively modest footpath width.

Although adjustments into shops requires work on private land, there is the potential to explore this further to investigate if other initiatives could be rolled out in the precinct to encourage businesses to provide better access into shops.

The Streetscape Masterplan recommends that Council continues work to explore initiatives to improve access into shops. Initiatives such as temporary ramps could be investigated and potentially be piloted on retail

streets such as on Brunswick Street.

Graffiti and particularly tagging of properties was raised as a concern by many community members. Particular hotspots were also identified where there is regular tagging of vacant properties. The community has asked for better and more frequent removal of graffiti.

Council has drafted a Graffiti Management Framework which outlines Council's approach to managing graffiti in Yarra. It includes strategies related to the removal of graffiti on Council sites and private land. It includes actions to conduct programmed graffiti removal in retail precincts and to explore alternative ideas, such as green walls and lighting, to assist in the prevention of graffiti.

Rose Street shared zone

Through previous Local Area Traffic Management (LATM) work, Rose Street has been earmarked as a shared zone to provide improved safety for people moving along this well-used street. Council aims to deliver this TAC funded proposal in the next financial year. There will be the opportunity for any treatment of this space (particularly where it meets Brunswick Street) to consider the concepts and recommendations that are made in this report to ensure a similar approach.

